




See More Online

KFB: Key Facts For Buyers

A Guide to This Property & the Local Area

Monday 23rd September 2024



NEPTUNE WAY, MANSFIELD, NG18

Mansfield Sales and Lettings Ltd.

3 Carrion Place Berry Hill Mansfield NG18 6BE 01623 575012

rich@mansfieldsales and lettings.co.uk www.mansfieldsales and lettings.co.uk





Property **Overview**









Property

Type: Detached

Bedrooms: 4

Floor Area: $1,453 \text{ ft}^2 / 135 \text{ m}^2$

Plot Area: 0.07 acres
Council Tax: Band E
Annual Estimate: £2,916
Title Number: NT562237

Tenure: Freehold

Local Area

Local Authority:

Conservation Area:

Flood Risk:

• Rivers & Seas

Surface Water

Nottinghamshire

No

No Risk

Very Low

Estimated Broadband Speeds

(Standard - Superfast - Ultrafast)

6

42

1000

mb/s

mb/s

mb/s





Satellite/Fibre TV Availability:



Mobile Coverage:

(based on calls indoors)





































Valid until 03.02.2031				
Score	Energy rating	Current	Potential	
92+	A		93 A	
81-91	В	85 B		
69-80	C			
55-68	D			
39-54	E			
21-38	F			
1-20	G			

Property **EPC - Additional Data**



Additional EPC Data

Property Type: House

Build Form: Detached

Transaction Type: New dwelling

Energy Tariff: Standard tariff

Main Fuel: Gas: mains gas

Flat Top Storey: No

Top Storey: 0

Previous Extension: 0

Open Fireplace: 0

Walls: Average thermal transmittance 0.27 W/m-¦K

Walls Energy: Very Good

Roof: Average thermal transmittance 0.11 W/m-¦K

Roof Energy: Very Good

Main Heating: Boiler and radiators, mains gas

Main Heating

Controls:

Time and temperature zone control

Hot Water System: From main system, waste water heat recovery

Hot Water Energy

Efficiency:

Very Good

Lighting: Low energy lighting in all fixed outlets

Floors: Average thermal transmittance 0.14 W/m-¦K

Total Floor Area: 135 m²

Area **Schools**





		Nursery	Primary	Secondary	College	Private
1	Berry Hill Primary School Ofsted Rating: Good Pupils: 451 Distance:0.62		✓			
2	St Peter's CofE Primary Academy, Mansfield Ofsted Rating: Good Pupils: 206 Distance:0.77		✓			
3	West Nottinghamshire College Ofsted Rating: Good Pupils:0 Distance:0.77			▽		
4	High Oakham Primary School Ofsted Rating: Good Pupils: 465 Distance:0.98		lacksquare			
5	Portland College Ofsted Rating: Outstanding Pupils:0 Distance:1.08			\checkmark		
6	Wynndale Primary School Ofsted Rating: Good Pupils: 232 Distance:1.16		✓			
7	Fountaindale School Ofsted Rating: Not Rated Pupils: 84 Distance:1.26			\checkmark		
8	St Patrick's Catholic Primary School, A Voluntary Academy Ofsted Rating: Good Pupils: 236 Distance:1.29		\checkmark			

Area **Schools**



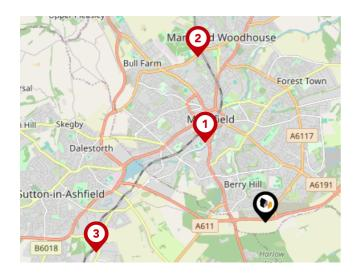


		Nursery	Primary	Secondary	College	Private
9	King Edward Primary School & Nursery Ofsted Rating: Good Pupils:0 Distance:1.41					
10	Asquith Primary School Ofsted Rating: Requires improvement Pupils: 326 Distance:1.43		igstar			
11	Oak Tree Primary School Ofsted Rating: Good Pupils: 206 Distance:1.6		lacksquare			
12	Heathlands Primary School Ofsted Rating: Good Pupils: 169 Distance:1.62		lacksquare			
13	Mansfield Primary Academy Ofsted Rating: Good Pupils: 225 Distance:1.62		\checkmark			
14	Dawn House School Ofsted Rating: Outstanding Pupils: 94 Distance:1.68			\checkmark		
15	Samworth Church Academy Ofsted Rating: Requires improvement Pupils: 1011 Distance:1.78			▽		
16)	Abbey Primary School Ofsted Rating: Good Pupils: 454 Distance:1.84		\checkmark			

Area

Transport (National)





National Rail Stations

Pin	Name	Distance
1	Mansfield Rail Station	1.78 miles
2	Mansfield Woodhouse Rail Station	3.18 miles
3	Sutton Parkway Rail Station	3.07 miles



Trunk Roads/Motorways

Pin	Name	Distance
1	M1 J27	5.68 miles
2	M1 J26	9.55 miles
3	M1 J28	6.44 miles
4	M1 J29	8.17 miles
5	M1 J29A	10.78 miles



Airports/Helipads

Pin	Name	Distance
1	East Mids Airport	21.44 miles
2	Finningley	25.73 miles
3	Humberside Airport	46.67 miles
4	Manchester Airport	48.49 miles



Area

Transport (Local)





Bus Stops/Stations

Pin	Name	Distance
1	Neptune Way	0.11 miles
2	Black Scotch Lane	0.13 miles
3	Star Walk	0.17 miles
4	Chestnut Hill	0.22 miles
5	Lindurst Way West	0.35 miles



Local Connections

Pin	Name	Distance
•	Hucknall Tram Stop	5.82 miles
2	Butler's Hill Tram Stop	6.44 miles
3	Moor Bridge Tram Stop	7.43 miles

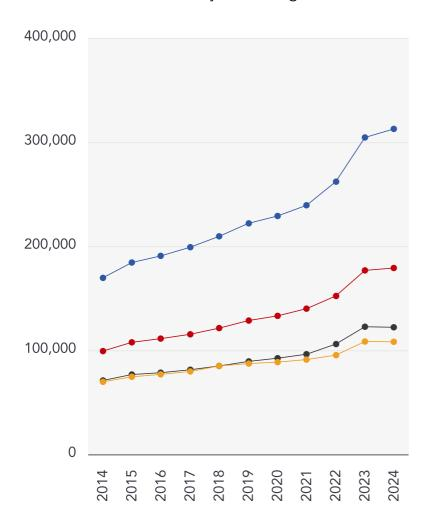


Market

House Price Statistics



10 Year History of Average House Prices by Property Type in NG18



Detached

+84.36%

Semi-Detached

+80.37%

Terraced

+71.85%

Flat

+55.11%

Mansfield Sales and Lettings Ltd. **About Us**





Mansfield Sales and Lettings Ltd.

Mansfield sales and lettings was established in 2023, after Rich had been working in the financial service industry, Rich was helping solicitors mortgage advisors etc put together sales and purchases of residential properties for buyers and sellers it was a natural progression to take a leap of faith and set up a estate agent's, Rich has a passion for customer service and looking at customer needs Mansfield sales and lettings open hours are a simple example of this they are open 10-8 Monday to Saturday. We have established links to local solicitors mortgage advisors and insurance advisors to help you step by step. We also have Shaun (Development director) who deals with Property Development and Jayne (Operations coordinator) is a member of the British landlords association and has a number of her own properties she rents out, she has been managing lettings for over 25 years.



Mansfield Sales and Lettings Ltd. **Testimonials**



Testimonial 1



Great place, friendly, knowledgeable, professional and go above and beyond.

Testimonial 2



Fantastic company, extremely professional and eager to help with any questions or enquiries I had! Definitely recommend!

Testimonial 3



Excellent service. Very friendly and knowledgeable and really put me at ease straight away. The communication was great and kept in touch with regular updates.. I would happily recommend to all my friends and family.







Agent **Disclaimer**



Important - Please Read

These particulars do not constitute any part of an offer or contract. All statements in these details are made without liability on the part of Mansfield Sales and Lettings Ltd. or the seller.

They should not be relied upon as a statement or representation of fact and, although believed to be correct, are not guaranteed and form no part of an offer or contract. Any intending buyers must satisfy themselves as to their correctness.

Please note that all appliances and heating systems are not tested by Mansfield Sales and Lettings Ltd. and therefore no warranties can be given as to their good working order.



Mansfield Sales and Lettings Ltd. **Data Quality**

We are committed to comprehensive property data being made available upfront to make the home buying and selling process quicker, easier and cheaper. This is why we have partnered with Sprift, the UK's leading supplier of property-specific data.



Contains public sector information licensed under the Open Government License v3.0

The information contained within this report is for general information purposes only and to act as a guide to the best way to market your property for the asking price.

Sprift Technologies Ltd aggregate this data from a wide variety of sources and while we endeavour to keep the information up to date and correct, we make no representations or warranties of any kind, express or implied, about the completeness, accuracy, reliability, of the information or related graphics contained within this report for any purpose.

Any reliance you place on such information is therefore strictly at your own risk. In no event will we be liable for any loss or damage including without limitation, indirect or consequential loss or damage, or any loss or damage whatsoever arising from loss of data or profits arising out of, or in connection with, the use of this report.



Mansfield Sales and Lettings Ltd.

3 Carrion Place Berry Hill Mansfield NG18 6BE

01623 575012

rich@mansfieldsalesandlettings.co.uk www.mansfieldsalesandlettings.co.uk





















