




See More Online

### KFB: Key Facts For Buyers

A Guide to This Property & the Local Area

Wednesday 07<sup>th</sup> August 2024



**NEW STREET, STRADBROKE, EYE, IP21** 

#### Whittley Parish | Diss

4-6 Market Hill Diss IP22 4JZ 01379640808 admin@whittleyparish.com https://www.whittleyparish.com/









#### Property **Overview**









#### **Property**

Type: Detached

**Bedrooms:** 

Floor Area: 1,065 ft<sup>2</sup> / 99 m<sup>2</sup>

Plot Area: 0.06 acres 1976-1982 Year Built: **Council Tax:** Band C **Annual Estimate:** £1,877 **Title Number:** SK234056

Freehold Tenure:

#### **Local Area**

**Local Authority:** Mid suffolk **Conservation Area:** 

Flood Risk:

• Rivers & Seas

Surface Water

No

No Risk

High

#### **Estimated Broadband Speeds**

(Standard - Superfast - Ultrafast)

26

mb/s

mb/s





#### **Mobile Coverage:**

(based on calls indoors)



















#### Satellite/Fibre TV Availability:











# Gallery **Photos**





















# Gallery **Photos**






















# Gallery **Photos**

















#### **NEW STREET, STRADBROKE, EYE, IP21**





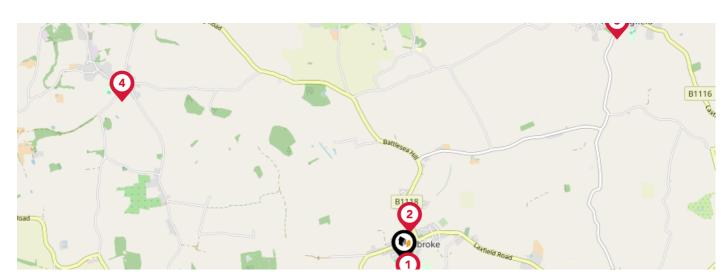
# Property **EPC - Certificate**



	New Street, Stradbroke, IP21	En	ergy rating
	Valid until 06.06.2034		
Score	Energy rating	Current	Potential
92+	A		
81-91	В		001.0
69-80	C		80   C
55-68	D		
39-54	E	53   E	
21-38	F		
1-20	G		

## Area **Schools**





		Nursery	Primary	Secondary	College	Private
<b>(1)</b>	Stradbroke High School			$\checkmark$		
	Ofsted Rating: Good   Pupils: 319   Distance:0.21					
(2)	Stradbroke Church of England Primary School					
<u> </u>	Ofsted Rating: Good   Pupils: 101   Distance:0.26					
<u>(3)</u>	Fressingfield Church of England Primary School					
•	Ofsted Rating: Good   Pupils: 136   Distance:2.79					
4	St Edmund's Primary School					
•	Ofsted Rating: Good   Pupils: 84   Distance: 2.94					
_	Worlingworth Church of England Voluntary Controlled Primary	/				
5	School		$\checkmark$			
	Ofsted Rating: Outstanding   Pupils: 70   Distance: 3.39					
6	All Saints Church of England Primary School, Laxfield					
<b>V</b>	Ofsted Rating: Outstanding   Pupils: 114   Distance: 3.9					
<b>7</b>	Occold Primary School					
<u> </u>	Ofsted Rating: Good   Pupils: 67   Distance: 4.89					
<u></u>	St Peter and St Paul Church of England Primary School, Eye					
Ÿ	Ofsted Rating: Good   Pupils: 186   Distance:5.11					

## Area **Schools**





		Nursery	Primary	Secondary	College	Private
9	Dennington Church of England Primary School Ofsted Rating: Good   Pupils: 67   Distance: 5.23		<b>▽</b>			
10	Hartismere School Ofsted Rating: Outstanding   Pupils: 991   Distance:5.53			$\checkmark$		
11)	Mendham Primary School Ofsted Rating: Good   Pupils: 86   Distance:6.28		$\checkmark$			
12	Dickleburgh Church of England Primary Academy (With Pre-School) Ofsted Rating: Outstanding   Pupils: 184   Distance: 6.36		$\checkmark$			
13	Earl Soham Community Primary School Ofsted Rating: Good   Pupils: 58   Distance:6.62		✓			
14)	Thomas Mills High School Ofsted Rating: Good   Pupils: 1159   Distance:6.71			$\checkmark$		
15)	Framlingham College Ofsted Rating: Not Rated   Pupils: 656   Distance: 6.92			igvee		
16	Framlingham Sir Robert Hitcham's Church of England Voluntary Aided Primary School Ofsted Rating: Good   Pupils: 339   Distance: 7.14	y	$\checkmark$			

#### Area

### **Transport (National)**





#### National Rail Stations

Pin	Name	Distance
•	Diss Rail Station	7.31 miles
2	Rail Station	12.72 miles
3	Entrance	12.72 miles



#### Trunk Roads/Motorways

Pin	Name	Distance
1	M11 J9	49.19 miles
2	M11 J10	50.31 miles
3	M11 J11	50.6 miles
4	M11 J13	50.99 miles
5	M11 J14	51.22 miles



#### Airports/Helipads

Pin	Name	Distance
1	Norwich International Airport	24.36 miles
2	International Airport	24.36 miles
3	Airport Passenger Terminal	24.38 miles
4	Cambridge Airport	47 miles



#### Area

### **Transport (Local)**





#### Bus Stops/Stations

Pin	Name	Distance
1	Bishops Way	0.01 miles
2	Priory Close	0.07 miles
3	White Hart	0.17 miles
4	New Street Close	0.17 miles
5	Shelton Hill	0.29 miles



#### Ferry Terminals

Pin	Name	Distance
1	Walberswick Ferry Landing	16.8 miles
2	Southwold Ferry Landing	16.81 miles

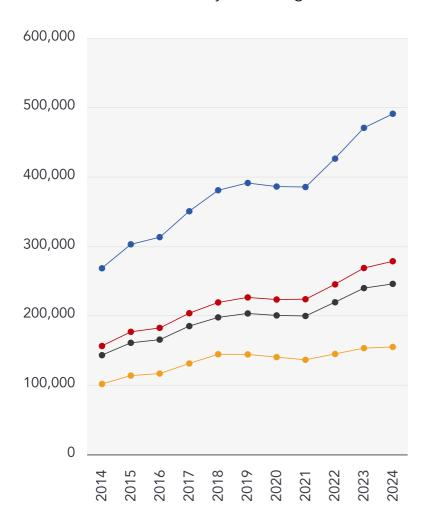


#### Market

#### **House Price Statistics**



10 Year History of Average House Prices by Property Type in IP21



Detached

+82.97%

Semi-Detached

+78.11%

Terraced

+71.77%

Flat

+52.51%

### Whittley Parish | Diss About Us





#### Whittley Parish | Diss

At Whittley Parish, we strive to offer the best experience for all of our valued clients. We employ an experienced team and support our people with the best processes, cutting edge technology, marketing and training. We continue to improve and learn from feedback to strive to be the best at what we do and achieve.

Our proactive approach combined with advertising across four major property portals (Rightmove, Zoopla, onthemarket.com and Primelocation) as well as on social media platforms; coupled with our large database of registered applicants allows us to promote our properties to the widest target market.

With family roots still at the heart of all operations, Alex Parish ensures the original ethos and vision continues to run throughout the company's core, never comprising the personal service its reputation has been built upon.



## Whittley Parish | Diss **Testimonials**



#### **Testimonial 1**



It was a pleasure doing business with the Attleborough branch. Kept to every promise made and acted really fast. Made a stressful time far less stressful.

**Testimonial 2** 



We asked Whittley Parish Diss to carry out a house valuation for us. Alex Parish came to do the job - he was kind, considerate and professional. The process was thorough but yet quick and easy for us. We couldn't ask for more - many thanks.

**Testimonial 3** 



The whole team at Whitley Parish were first class from first introduction to final sale. With lots of estate agents in the Long Stratton area, this is the only one you need to know. Excellent would highly recommend.



/whittleyparishmanagementltd



/whittleyparish



/whittleyparish/?hl=en



## Whittley Parish | Diss Data Quality

We are committed to comprehensive property data being made available upfront to make the home buying and selling process quicker, easier and cheaper. This is why we have partnered with Sprift, the UK's leading supplier of property-specific data.



### Contains public sector information licensed under the Open Government License v3.0

The information contained within this report is for general information purposes only and to act as a guide to the best way to market your property for the asking price.

Sprift Technologies Ltd aggregate this data from a wide variety of sources and while we endeavour to keep the information up to date and correct, we make no representations or warranties of any kind, express or implied, about the completeness, accuracy, reliability, of the information or related graphics contained within this report for any purpose.

Any reliance you place on such information is therefore strictly at your own risk. In no event will we be liable for any loss or damage including without limitation, indirect or consequential loss or damage, or any loss or damage whatsoever arising from loss of data or profits arising out of, or in connection with, the use of this report.



#### Whittley Parish | Diss

4-6 Market Hill Diss IP22 4JZ 01379640808

admin@whittleyparish.com https://www.whittleyparish.com/





















