




See More Online

# KFB: Key Facts For Buyers

A Guide to This Property & the Local Area **Thursday 11<sup>th</sup> July 2024** 



THE STREET, BROCKDISH, DISS, IP21

#### Whittley Parish | Diss

4-6 Market Hill Diss IP22 4JZ 01379640808 admin@whittleyparish.com https://www.whittleyparish.com/









## Property **Overview**









#### **Property**

Type: Detached

**Bedrooms:** 

Plot Area: 1.34 acres **Council Tax:** Band C £2,007 **Annual Estimate: Title Number:** NK104662

Freehold Tenure:

#### **Local Area**

**Local Authority:** Norfolk **Conservation Area:** Brockdish

Flood Risk:

• Rivers & Seas No Risk Low

Surface Water

**Estimated Broadband Speeds** (Standard - Superfast - Ultrafast)

8

mb/s

80 mb/s

mb/s







#### Mobile Coverage:

(based on calls indoors)













#### Satellite/Fibre TV Availability:























# Planning History **This Address**



Planning records for: The Street, Brockdish, Diss, IP21

Reference -	- 2002/0283			
Decision:	Decided			

Date: 18th February 2002

Description:

Replacement of windows with double glazed panes in same style

# Gallery **Photos**





















# Gallery **Photos**

















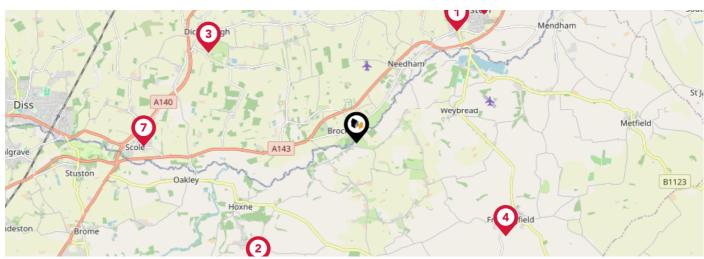


### THE STREET, BROCKDISH, DISS, IP21



# Area **Schools**

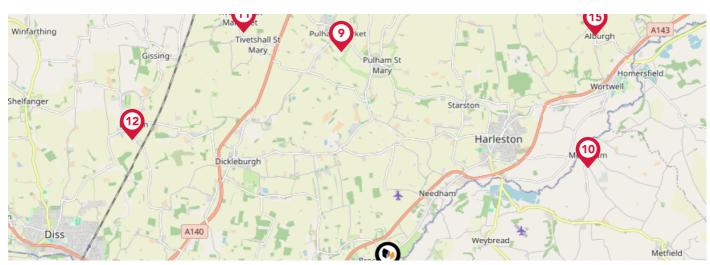




		Nursery	Primary	Secondary	College	Private
1	Archbishop Sancroft High School (A Church of England Academy)  Ofsted Rating: Good   Pupils: 455   Distance: 2.73			$\checkmark$		
2	St Edmund's Primary School Ofsted Rating: Good   Pupils: 84   Distance: 2.86		<b>▽</b>			
3	Dickleburgh Church of England Primary Academy (With Pre- School) Ofsted Rating: Outstanding   Pupils: 184   Distance:3.15		$\checkmark$			
4	Fressingfield Church of England Primary School Ofsted Rating: Good   Pupils: 136   Distance: 3.18		✓			
5	Harleston CofE Primary Academy Ofsted Rating: Good   Pupils: 456   Distance: 3.28		<b>✓</b>			
6	Stradbroke Church of England Primary School Ofsted Rating: Good   Pupils: 101   Distance: 3.53		<b>✓</b>			
7	Scole Church of England Voluntary Controlled Primary School Ofsted Rating: Good   Pupils: 79   Distance: 3.86		<b>▽</b>			
8	Stradbroke High School Ofsted Rating: Good   Pupils: 319   Distance: 3.98			$\checkmark$		

# Area **Schools**





		Nursery	Primary	Secondary	College	Private
9	Pulham Church of England Primary School Ofsted Rating: Good   Pupils: 131   Distance: 4.09		<b>✓</b>			
10	Mendham Primary School Ofsted Rating: Good   Pupils: 86   Distance:4.1		<b>▽</b>			
11)	Tivetshall Community Primary School Ofsted Rating: Good   Pupils: 14   Distance: 5.07		$\checkmark$			
12	Burston Community Primary School Ofsted Rating: Good   Pupils: 36   Distance: 5.22		$\checkmark$			
13	Wilby Church of England Voluntary Controlled Primary School Ofsted Rating: Good   Pupils: 87   Distance: 5.38		$\checkmark$			
14)	St Peter and St Paul Church of England Primary School, Eye Ofsted Rating: Good   Pupils: 186   Distance: 5.53		<b>✓</b>			
15)	Alburgh with Denton Church of England Primary School Ofsted Rating: Good   Pupils: 101   Distance:5.7		<b>▽</b>			
16)	Hartismere School Ofsted Rating: Outstanding   Pupils: 991   Distance: 5.74			$\checkmark$		

## Area

## **Transport (National)**





#### National Rail Stations

Pin	Name	Distance
•	Diss Rail Station	5.41 miles
2	Diss Rail Station	5.42 miles
3	Diss Rail Station	5.42 miles



### Trunk Roads/Motorways

Pin	Name	Distance
1	M11 J9	49.89 miles
2	M11 J10	50.8 miles
3	M11 J11	50.74 miles
4	M11 J13	50.86 miles
5	M11 J14	50.97 miles



### Airports/Helipads

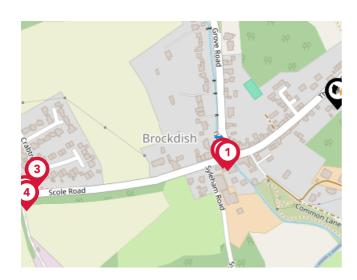
Pin	Name	Distance
1	International Airport	20.69 miles
2	Norwich International Airport	20.69 miles
3	Airport Passenger Terminal	20.72 miles
4	Norwich International Airport	20.72 miles



## Area

# **Transport (Local)**





### Bus Stops/Stations

Pin	Name	Distance
•	village hall	0.14 miles
2	village hall	0.15 miles
3	Waveney Heights	0.35 miles
4	Crabtree Rise	0.37 miles
5	Crabtree Rise	0.37 miles



### **Local Connections**

Pin	Name	Distance
1	Wymondham Abbey (Mid Norfolk Railway)	15.14 miles



### Ferry Terminals

Pin	Name	Distance
1	Reedham Ferry North	18.06 miles
2	Reedham Ferry South	18.04 miles
3	Reedham Ferry South	18.05 miles

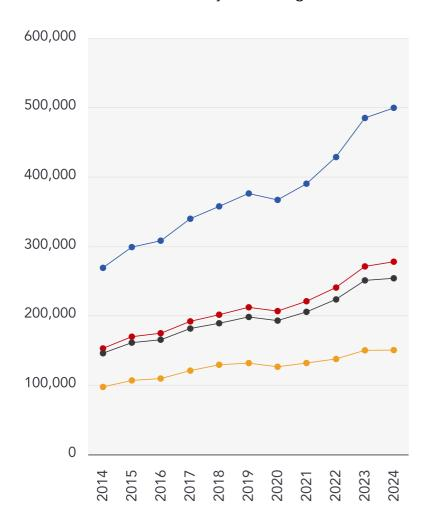


## Market

### **House Price Statistics**



10 Year History of Average House Prices by Property Type in IP21



Detached

+85.73%

Semi-Detached

+81.75%

Terraced

+74.03%

Flat

+54.55%

# Whittley Parish | Diss About Us





#### Whittley Parish | Diss

At Whittley Parish, we strive to offer the best experience for all of our valued clients. We employ an experienced team and support our people with the best processes, cutting edge technology, marketing and training. We continue to improve and learn from feedback to strive to be the best at what we do and achieve.

Our proactive approach combined with advertising across four major property portals (Rightmove, Zoopla, onthemarket.com and Primelocation) as well as on social media platforms; coupled with our large database of registered applicants allows us to promote our properties to the widest target market.

With family roots still at the heart of all operations, Alex Parish ensures the original ethos and vision continues to run throughout the company's core, never comprising the personal service its reputation has been built upon.



# Whittley Parish | Diss **Testimonials**



#### **Testimonial 1**



It was a pleasure doing business with the Attleborough branch. Kept to every promise made and acted really fast. Made a stressful time far less stressful.

**Testimonial 2** 



We asked Whittley Parish Diss to carry out a house valuation for us. Alex Parish came to do the job - he was kind, considerate and professional. The process was thorough but yet quick and easy for us. We couldn't ask for more - many thanks.

**Testimonial 3** 



The whole team at Whitley Parish were first class from first introduction to final sale. With lots of estate agents in the Long Stratton area, this is the only one you need to know. Excellent would highly recommend.



/whittleyparishmanagementltd



/whittleyparish



/whittleyparish/?hl=en



# Whittley Parish | Diss **Data Quality**

We are committed to comprehensive property data being made available upfront to make the home buying and selling process quicker, easier and cheaper. This is why we have partnered with Sprift, the UK's leading supplier of property-specific data.



# Contains public sector information licensed under the Open Government License v3.0

The information contained within this report is for general information purposes only and to act as a guide to the best way to market your property for the asking price.

Sprift Technologies Ltd aggregate this data from a wide variety of sources and while we endeavour to keep the information up to date and correct, we make no representations or warranties of any kind, express or implied, about the completeness, accuracy, reliability, of the information or related graphics contained within this report for any purpose.

Any reliance you place on such information is therefore strictly at your own risk. In no event will we be liable for any loss or damage including without limitation, indirect or consequential loss or damage, or any loss or damage whatsoever arising from loss of data or profits arising out of, or in connection with, the use of this report.



#### Whittley Parish | Diss

4-6 Market Hill Diss IP22 4JZ 01379640808

admin@whittleyparish.com https://www.whittleyparish.com/





















