

See More Online

## KFB: Key Facts For Buyers

A Guide to This Property & the Local Area

Wednesday 21<sup>st</sup> August 2024



### THE GRANGE, DORMY AVENUE, PLYMOUTH, PL3 5BE

6 Mannamead Road Plymouth Devon PL4 7AA 01752 256000 property@langtownandcountry.com www.langtownandcountry.com





### Property **Overview**



#### Property

_		_	
Туре:	Detached	Tenure:	Freehold
Bedrooms:	4		
Floor Area:	2,012 ft <sup>2</sup> / 187 m <sup>2</sup>		
Plot Area:	0.35 acres		
Council Tax :	Band F		
Annual Estimate:	£3,199		
Title Number:	DN102182		
UPRN:	100041162380		

#### Local Area

Local Authority:	City of plymouth		
<b>Conservation Area:</b>	MANNAMEAD		
Flood Risk:			
<ul> <li>Rivers &amp; Seas</li> </ul>	No Risk		
Surface Water	Very Low		

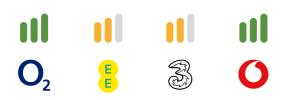
#### **Estimated Broadband Speeds** (Standard - Superfast - Ultrafast)

**8** 80 mb/s





Mobile Coverage: (based on calls indoors)



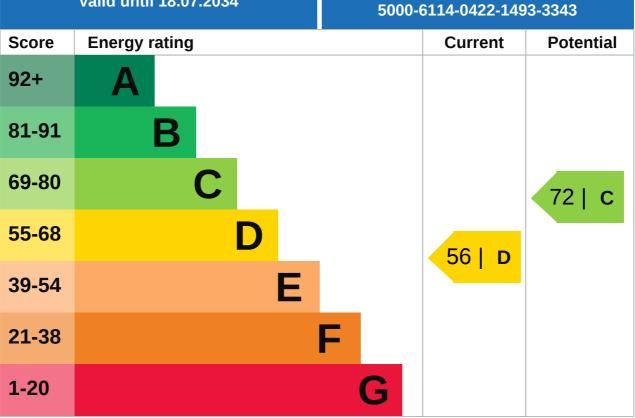
Satellite/Fibre TV Availability:





### Property EPC - Certificate





### Property EPC - Additional Data

#### Additional EPC Data

Property Type:	Detached house
Flat Top Storey:	No
Top Storey:	0
Previous Extension:	0
Open Fireplace:	0
Walls:	Cavity wall as built no insulation (assumed)
Walls Energy:	Poor
Roof:	Pitched 100 mm loft insulation
Roof Energy:	Average
Main Heating:	Boiler and radiators mains gas
Main Heating Controls:	Programmer room thermostat and TRVs
Hot Water System:	From main system
Hot Water Energy Efficiency:	Good
Lighting:	Low energy lighting in all fixed outlets
Floors:	Suspended no insulation (assumed)
Total Floor Area:	187 m <sup>2</sup>

### Area **Schools**

St-Bud	eaux	Manadon Roundab	The Parky	Eggbuckland	Leigham		A Start
Barne Barton	Weston Mill	Manadon Roui	n Rour ndabout	8 2 22	23 K.	NZ =	Con and
	ARCIN	Pennycross		Forder-Vall	Farm		Woodford
	North Prospect	t	3 5	gher Compton	Deer Park		
AT a CTP	Keyham		##124			Un	derwood Plymptor
	1 starting		S ( P) w	er Compton Effo	ord and the		
	N N	lilehouse	- 200		Riymouth	-75	Merafield Plymp
		Ser. 1 13.1	4 utley_Lips			Marsh Mills Rou	ndabout
	Morice Town Stoke		6 KA				2 Charles of States
	- 4n - 54	Pennycomequick	ARC 4	Mount Gould	H - P YA	S me	A38
Torpoint 3	TO AC	General Color G	reenbank St	.Judes	Chelson	C	
			観くど		Meadow		

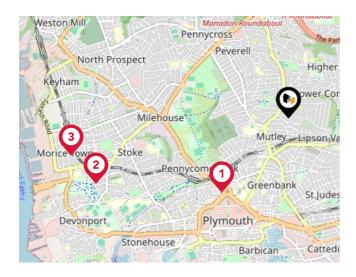
		Nursery	Primary	Secondary	College	Private
•	<b>Hyde Park Infants' School</b> Ofsted Rating: Not Rated   Pupils: 243   Distance:0.36					
2	<b>Hyde Park Junior School</b> Ofsted Rating: Good   Pupils: 355   Distance:0.38					
3	King's School Ofsted Rating: Not Rated   Pupils: 298   Distance:0.4					
4	<b>Plymouth College</b> Ofsted Rating: Not Rated   Pupils: 513   Distance:0.4			$\checkmark$		
5	Compton CofE Primary School Ofsted Rating: Good   Pupils: 431   Distance:0.43					
6	Plymouth High School for Girls Ofsted Rating: Good   Pupils: 816   Distance:0.65			$\checkmark$		
Ø	Lipson Vale Primary School Ofsted Rating: Good   Pupils: 405   Distance:0.65					
8	Eggbuckland Community College Ofsted Rating: Requires improvement   Pupils: 1040   Distance:0.76					

### Area **Schools**

St-Budeaux	Manadon Roun	dabout Eggbuckland n Roundabout	
arne Barton Weston Mill	Manadon Roundabou		A Company of the
North Prosp	Peverell	The Parkway Austin Farm Forder Volley Interchange Deer Park Higher Compton	Woodford Colebroo Village
Keyham			Underwood Plympton
and the second sec		ower Compton 12 ford	
	Milehouse	14) ira	Merafield Plympton
	Mutle	y Lipson Vale 13	Marsh Mills Houndabout
Morice Town Sto			A A A A
	Pennycomequ 9 G 10	ank Mount Gould	A38
Devonport	Plymouth	Chei Meau	

		Nursery	Primary	Secondary	College	Private
9	Fletewood School at Derry Villas Ofsted Rating: Good   Pupils: 58   Distance:0.84					
10	Mount Street Primary School Ofsted Rating: Good   Pupils: 258   Distance:0.86					
	Salisbury Road Primary School Ofsted Rating: Good   Pupils: 381   Distance:0.89					
12	High View School Ofsted Rating: Outstanding   Pupils: 356   Distance:0.9					
13	Lipson Co-operative Academy Ofsted Rating: Good   Pupils: 1102   Distance:0.93					
14	Laira Green Primary School Ofsted Rating: Good   Pupils: 230   Distance:0.97					
15	Manadon Vale Primary School Ofsted Rating: Good   Pupils: 416   Distance:1.01					
16	Arts University Plymouth Ofsted Rating: Good   Pupils:0   Distance:1.04					

### Area Transport (National)



#### National Rail Stations

Pin	Name	Distance
	Plymouth Rail Station	0.94 miles
2	Devonport Rail Station	1.92 miles
3	Dockyard (Plymouth) Rail Station	2.09 miles



# Cornwall National Londscape Piton Truro

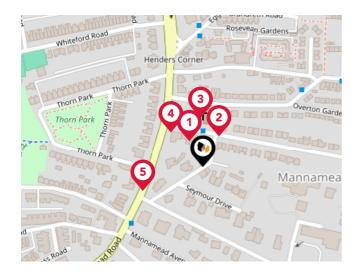
#### Trunk Roads/Motorways

Pin	Name	Distance
	M5 J31	33.75 miles
2	M5 J30	36.89 miles
3	M5 J29	37.66 miles
4	M5 J28	46.29 miles

#### Airports/Helipads

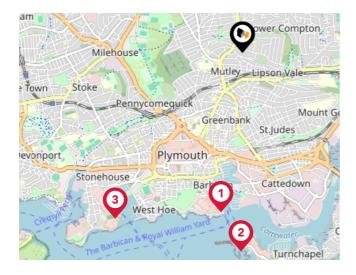
Pin	Name	Distance
	Plymouth City Airport	2.57 miles
2	Exeter International Airport	39.32 miles
3	Newquay St Mawgan Airport	38.82 miles
4	Penzance Airport	63.97 miles

### Area Transport (Local)



#### **Bus Stops/Stations**

Pin	Name	Distance
1	Emmanuel Church South	0.03 miles
2	Dormy Avenue	0.04 miles
3	Compton Park Road	0.06 miles
4	Emmanuel Church	0.06 miles
5	Thorn Park	0.08 miles



#### Ferry Terminals

Pin	Name	Distance
	Plymouth (Barbican) Landing Stage	1.52 miles
2	Plymouth Mount Batten Ferry Landing	1.88 miles
3	Plymouth Ferry Terminal	1.97 miles

### **Data Quality**

We are committed to comprehensive property data being made available upfront to make the home buying and selling process quicker, easier and cheaper. This is why we have partnered with Sprift, the UK's leading supplier of propertyspecific data.



## Contains public sector information licensed under the Open Government License v3.0

The information contained within this report is for general information purposes only and to act as a guide to the best way to market your property for the asking price.

Sprift Technologies Ltd aggregate this data from a wide variety of sources and while we endeavour to keep the information up to date and correct, we make no representations or warranties of any kind, express or implied, about the completeness, accuracy, reliability, of the information or related graphics contained within this report for any purpose.

Any reliance you place on such information is therefore strictly at your own risk. In no event will we be liable for any loss or damage including without limitation, indirect or consequential loss or damage, or any loss or damage whatsoever arising from loss of data or profits arising out of, or in connection with, the use of this report.

