




KFB: Key Facts For Buyers

A Guide to This Property & the Local Area

Wednesday 24th July 2024



3, HATSHILL CLOSE, PLYMOUTH, PL6 8NN

Lang Town & Country

6 The Broadway Plymstock Plymouth PL9 7AU 01752 456000

Abi@langtownandcountry.com www.langtownandcountry.com









Property **Overview**





Property

Detached Type:

Bedrooms:

Floor Area: $2,238 \text{ ft}^2 / 208 \text{ m}^2$

Plot Area: 0.26 acres Year Built: 1976-1982 **Council Tax:** Band F **Annual Estimate:** £3,199 **Title Number:** DN97932 **UPRN:** 100040447321 **Last Sold Date:** 17/06/2010 **Last Sold Price:** £428,000 £215 Last Sold £/ft²: Tenure: Freehold

Local Area

Local Authority:

Conservation Area:

Flood Risk:

• Rivers & Seas

Surface Water

City of plymouth

No

No Risk

Low

Estimated Broadband Speeds

(Standard - Superfast - Ultrafast)

1000

mb/s

mb/s





Mobile Coverage:

(based on calls indoors)













Satellite/Fibre TV Availability:















3 Hatshill Close PLYMOUTH PL6 8NN Energy rating				
	Valid until 13.06.2034		ertificate num 2045-0122-139	
Score	Energy rating		Current	Potential
92+	A			
81-91	В			01 5
69-80	С		74 C	81 B
55-68	D			
39-54	E			
21-38		F		
1-20		G		

Property

EPC - Additional Data



Additional EPC Data

Property Type: Detached house

Flat Top Storey: No

Top Storey: 0

Previous Extension: 0

Open Fireplace: 0

Walls: Cavity wall filled cavity

Walls Energy: Good

Roof: Pitched 300 mm loft insulation

Roof Energy: Very good

Main Heating: Boiler and radiators mains gas

Main Heating

Controls:

Programmer room thermostat and TRVs

Hot Water System: From main system

Hot Water Energy

Efficiency:

Good

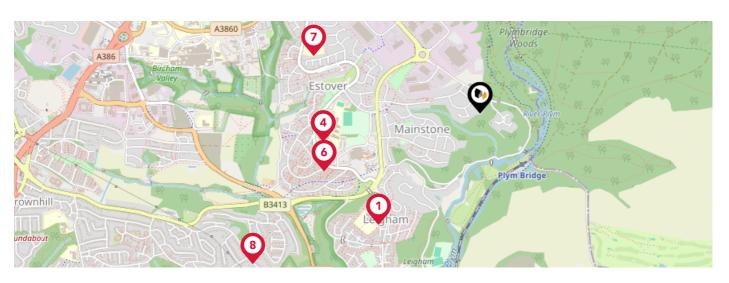
Lighting: Low energy lighting in all fixed outlets

Floors: Solid no insulation (assumed)

Total Floor Area: 208 m²

Area **Schools**





		Nursery	Primary	Secondary	College	Private
①	Leigham Primary School Ofsted Rating: Good Pupils: 426 Distance:0.71		✓			
2	Plym Bridge Nursery and Day Care Ofsted Rating: Good Pupils: 55 Distance:0.75	▽				
3	Tor Bridge High Ofsted Rating: Good Pupils: 1251 Distance:0.75			\checkmark		
4	Cann Bridge School Ofsted Rating: Good Pupils: 91 Distance:0.75			\checkmark		
5	Tor Bridge Primary School Ofsted Rating: Special Measures Pupils: 170 Distance:0.79		\checkmark			
6	Tor Bridge Primary School Ofsted Rating: Inadequate Pupils:0 Distance:0.79		✓			
7	Thornbury Primary School Ofsted Rating: Good Pupils: 285 Distance: 0.83		✓			
8	St Edward's CofE Primary School Ofsted Rating: Good Pupils: 206 Distance:1.29		▽			

Area **Schools**





		Nursery	Primary	Secondary	College	Private
9	St Matthew's Church of England Primary and Nursery Academy Ofsted Rating: Good Pupils: 430 Distance:1.31	y	✓			
10	Woodford Primary School Ofsted Rating: Good Pupils: 439 Distance:1.38		\checkmark			
11	Austin Farm Academy Ofsted Rating: Inadequate Pupils: 172 Distance:1.58		▽			
12	Boringdon Primary School Ofsted Rating: Outstanding Pupils: 419 Distance:1.59		\checkmark			
(13)	Hele's School Ofsted Rating: Good Pupils: 1243 Distance:1.63			▽		
14	Bickleigh Down Church of England Primary School Ofsted Rating: Good Pupils: 413 Distance:1.65		✓			
1 5	Eggbuckland Vale Primary School Ofsted Rating: Good Pupils: 413 Distance:1.78		✓			
16	Widewell Primary Academy Ofsted Rating: Good Pupils: 230 Distance: 1.93		✓			

Area

Transport (National)





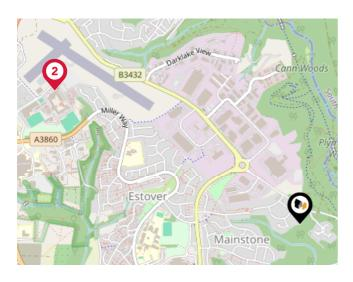
National Rail Stations

Pin	Name	Distance
1	Plymouth Rail Station	3.59 miles
2	Plymouth Rail Station	3.63 miles
3	Keyham Rail Station	4.52 miles



Trunk Roads/Motorways

Pin	Name	Distance
1	M5 J31	31.07 miles
2	M5 J30	34.21 miles
3	M5 J29	34.97 miles
4	M5 J28	43.61 miles



Airports/Helipads

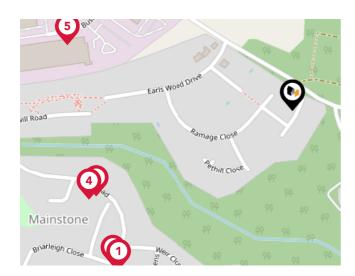
Pin	Name	Distance
1	Plymouth City Airport	1.32 miles
2	Plymouth City Airport	1.32 miles
3	Exeter International Airport	36.64 miles
4	Exeter International Airport	36.64 miles



Area

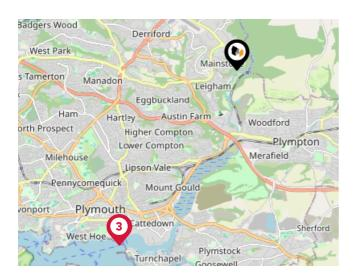
Transport (Local)





Bus Stops/Stations

Pin	Name	Distance
1	Weir Close	0.28 miles
2	Towers Close	0.25 miles
3	Weir Close	0.28 miles
4	Towers Close	0.26 miles
5	Bush Park	0.28 miles



Ferry Terminals

Pin	Name	Distance
1	Plymouth (Barbican) Landing Stage	3.97 miles
2	Plymouth (Barbican) Landing Stage	3.97 miles
3	Plymouth (Barbican) Landing Stage	3.97 miles



Lang Town & Country **Data Quality**

We are committed to comprehensive property data being made available upfront to make the home buying and selling process quicker, easier and cheaper. This is why we have partnered with Sprift, the UK's leading supplier of property-specific data.



Contains public sector information licensed under the Open Government License v3.0

The information contained within this report is for general information purposes only and to act as a guide to the best way to market your property for the asking price.

Sprift Technologies Ltd aggregate this data from a wide variety of sources and while we endeavour to keep the information up to date and correct, we make no representations or warranties of any kind, express or implied, about the completeness, accuracy, reliability, of the information or related graphics contained within this report for any purpose.

Any reliance you place on such information is therefore strictly at your own risk. In no event will we be liable for any loss or damage including without limitation, indirect or consequential loss or damage, or any loss or damage whatsoever arising from loss of data or profits arising out of, or in connection with, the use of this report.



Lang Town & Country

6 The Broadway Plymstock Plymouth PL9 7AU

01752 456000

Abi@langtownandcountry.com www.langtownandcountry.com





















